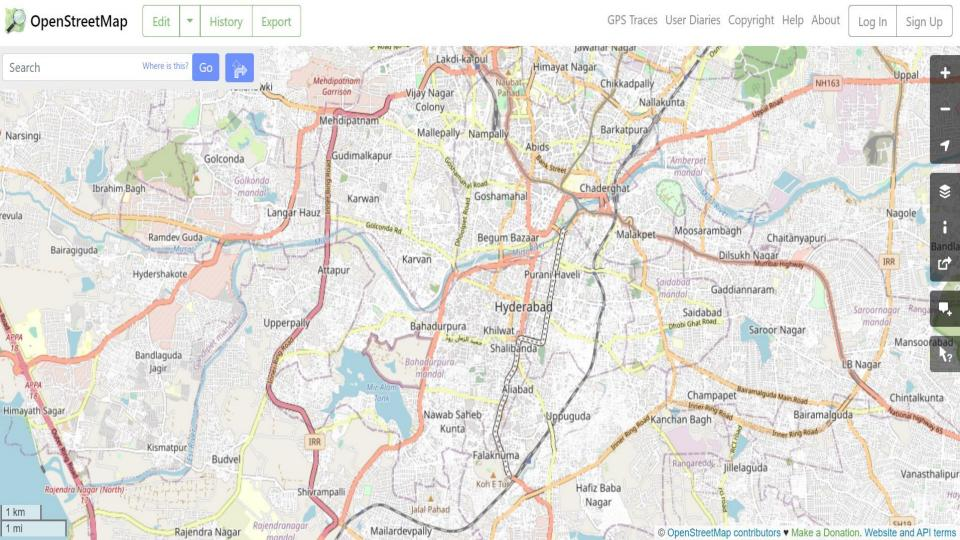




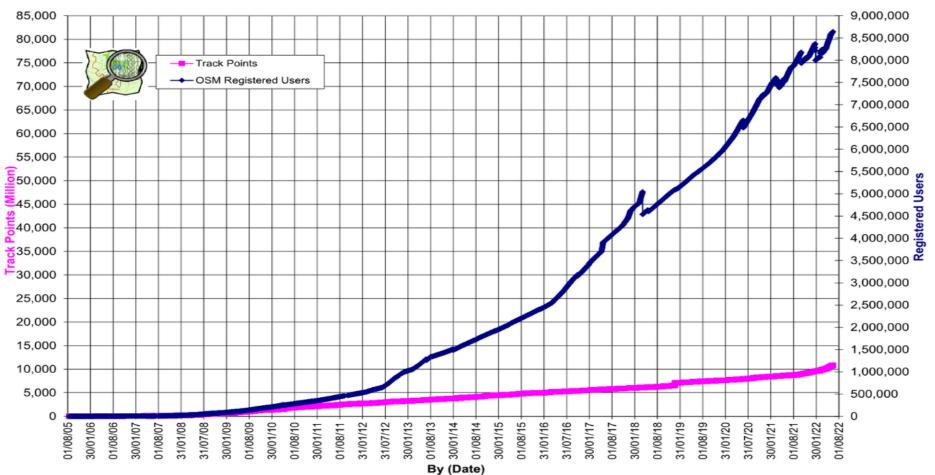
Catalyzing Open Mapping movement

nama.budhathoki@hotosm.org



OpenStreetMap Database Statistics

Users and User gpx Uploads (track points)





Humanitarian OpenStreetMap Team (HOT) is an international team dedicated to humanitarian action and **community** development through open mapping.



Everyone is **Counted**

Map data is accessible and used in decisions that save and improve lives

Everyone can **engage** and contribute to the map



How can open mapping support humanitarian response?



How can open mapping support development programming?



HOT will catalyze Open Mapping movement in 4 priority regions

Link: priority country list



Audacious Goals:

- 1. Map an area home to 1B people
- 2. Engage and mobilize 1M mappers

Impact Areas



Disasters & Climate Resilience

Anticipatory action / risk reduction, response and building resilience to climate related events



Public Health

Access to health services, vaccination campaigns, outbreak preparedness and surveillance



Created by Creative Mania from Noun Project

Sustainable Cities & Communities

Urban dwellings & infrastructure including access to basic services, waste mgmt, transport, resilience



Displacement & Safe Migration

Supporting those forced from home including IDPs, refugees, asylum seekers and access to services in camp and urban settings



Gender Equality

Equal rights, equal participation, and improved understanding of gendered issues through digital inclusion

Data quality: Monitor data quality and validate contributions





Support humanitarian response by

creating open maps and data to respond to disasters and reach target communities



Mobilize contributors

to generate map data for development and humanitarian aid

Partnerships: Co-

create maps with organizations worldwide that support critical decisions



What we do



Tech: Develop free, userfriendly open source mapping tools



Mobilising funds for open

mapping organisations and communities to address local challenges





Support OSM communities to prepare for and respond

to disasters and local development challenges



Capacity development:

Provide training, mentoring, internships, skillsharing

BOOSTER GRANTS

2021 - Provided Grants for open mapping communities in Philippines, Nepal, and Bangladesh.
Supported growth in Fiji and Kiribati
2022 - Launched Booster Grants in India, Sri Lanka and Indonesia

MAP AND CHAT HOUR

Regional monthly meet and greet with OSM mappers. Opportunity to map, learn, and chat with community members.

- +7 sessions
- + reached over 700+ participants
- + mapped more than 200K buildings and 50K POIs

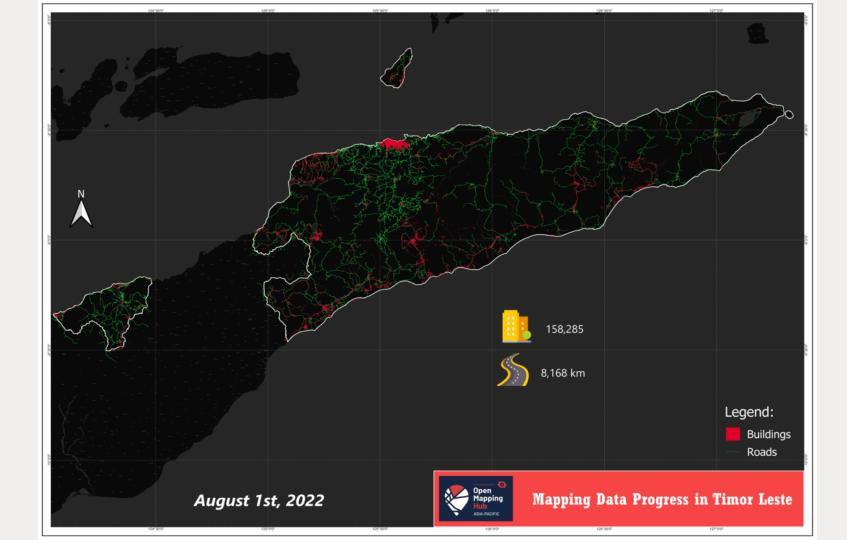


TRAINED AND MENTORED

17 OSM LEADS SPANNING 10 COUNTRIES WITH 10 COMMUNITY PROJECTS

SHE LEADS & SHE INSPIRES





Strategic Partnerships

- Governments at all level
- INGOs
- Social impact communities and enterprises
- Academia
- Grass-roots community organizations

We can help you to create and use free, detailed, up-to-date maps of the areas where you work



Join the movement!

nama.budhathoki@hotosm.org